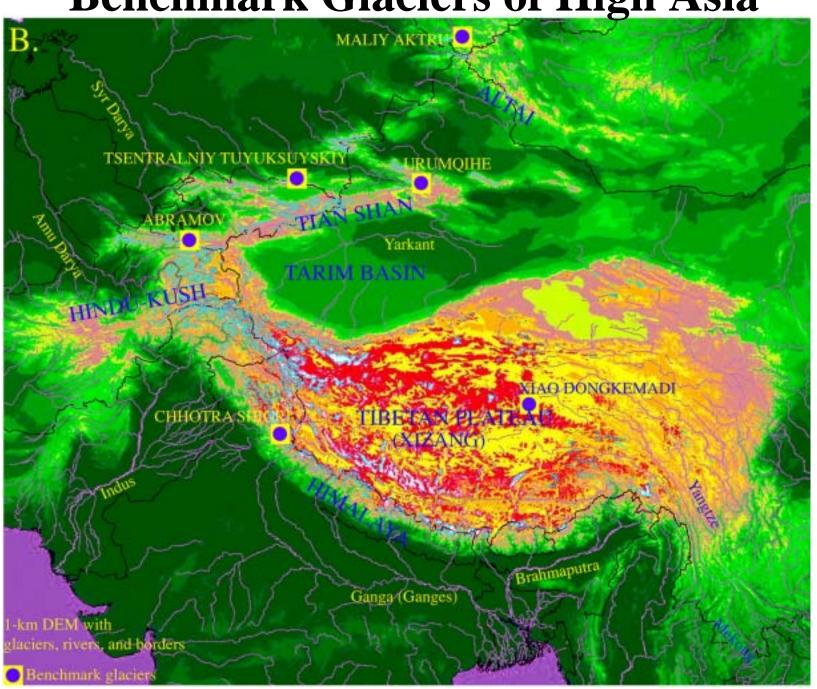
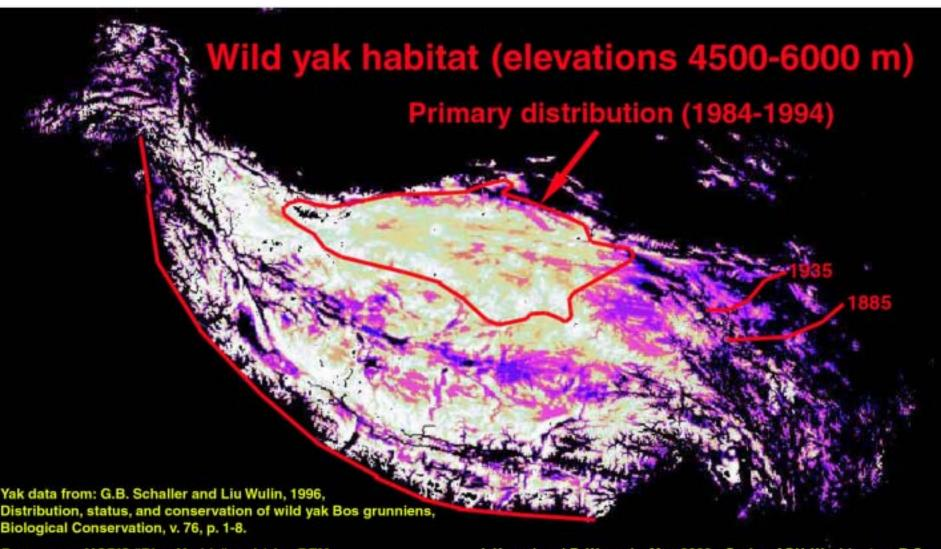
HIGH ICE Continuation IV

Sum-up and Future Courses

Benchmark Glaciers of High Asia

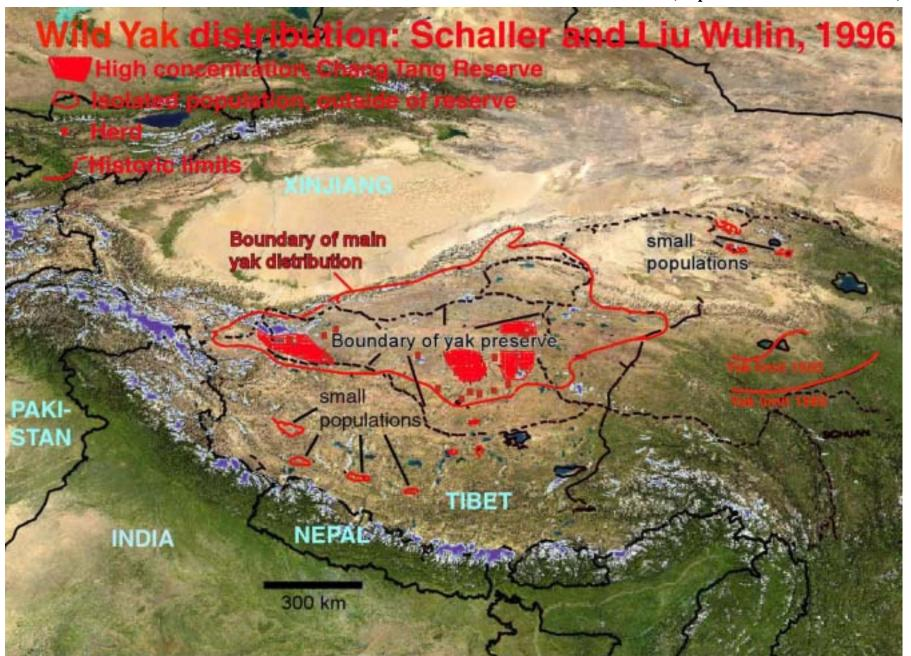


Conservation potential in High Asia



Conservation potential

MODIS base map GLIMS glacier database Yak database (map of Schaller and Wulin 1996)



HIGH ICE: Sum-up Westerlies (jet stream, MODIS 1-km with glacier database