

Global Land Ice Measurements from Space (Newly revamped website! http://www.glims.org)

Glim: "A Glimpse of a Passing Phenomenon"

ASTER Science Team Meeting Pasadena, California, March 2004



GLIMS www.GLIMS.org Programmatic developments -- U.S. funding/projects -- GLIMS consortium organizational development **NSIDC mini-presentation** -- GLIMS Data archive -- Data analysis quality assessment "round-robin" Sample results of ASTER/glacier science results, limalaya ew GLIMS-related collaborations (and you are invited) -- HIGH ICE (High Asian Institutes of Glaciology: Hydrology, Ice, Climate, and Environment) -- Siachen International Peace Park (Kashmir)

NASA OES-02

ASTER Science Team Member Proposal (funded)

Global Land Ice Measurements from Space (GLIMS) Core Functions: International Organization, ASTER Glacier Image Data Management, and Glacier Hazard/Emergency Response

PI, Jeffrey S. Kargel

New NSIDC GLIMS Funding

REASoN CAN: Detection and Evaluation of Change in Glacier Systems Using the Global Land Ice Measurements from Space (GLIMS) Database (PI: Richard Armstrong)

NRA-03-OES-02: GLIMS Core Functions (PI: Richard Armstrong)

Other funded GLIMS proposals

- M. Bishop and J. Shroder, UNO/Omaha, OES-02, "Climate Forcing and Glaciers in the Western Himalaya: Assessing Glacier Fluctuations using ASTER Data"
- G. Hamilton, U Maine, OES-02, "High-resolution Satellite Image Mapping of Arctic Glacier and Ice-cap Fluctuations: Evidence for Regional Climate Change and their Contribution to Sealevel"
- A. Fountain, PSU/Portland, OES-02, Topic: *ELA and glaciers of Alaska and the Conterminous U.S.*



Global Land Ice Measurements from Space

www.GLIMS.org

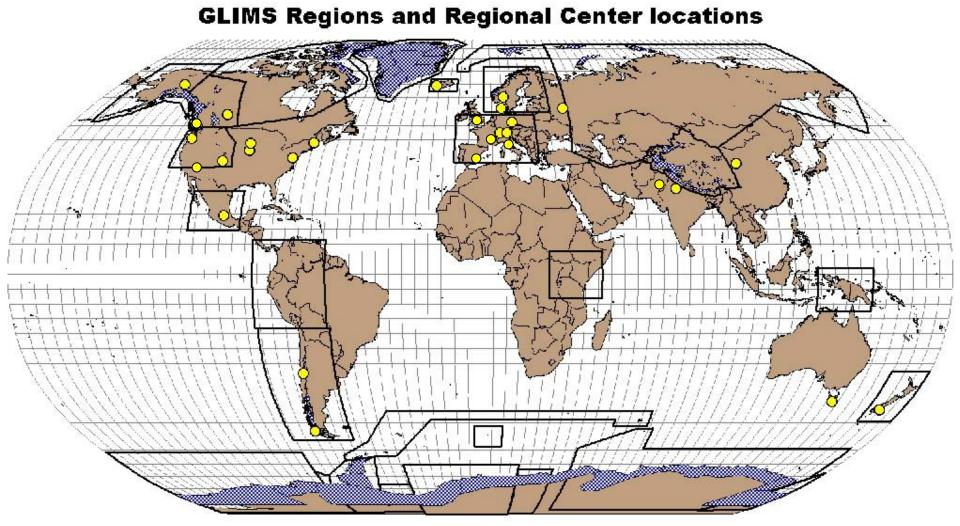
GLIMS primary goal: Determine extent and changes of Earth's glaciers

PREVIOUS RESULTS AND CONTINUING TASKS:

- Acquired ~40,000 ASTER L1A scenes (of any quality)
- Archived and distributed over 5000 L1B glacier scenes
- Timely ASTER imaging response to glacier hazard events
- Purchased 150+ Landsat ETM+ scenes for RC ftp download
- 25 Regional Centers producing digital maps of glaciers and glacier change
 - Mapping current extent of exposed land ice and debris-covered ice
 - High resolution surface displacement fields
 - Automating data extraction from ASTER
 - GLIMSView tool for glacier analysis
 - Glacier lake extent and temperature variations using multi TIR bands
- Designed GIS digital database for GLIMS glacier inventory (NSIDC)
- GLIMS book (Praxis-Springer) in the works!

FUNDING:

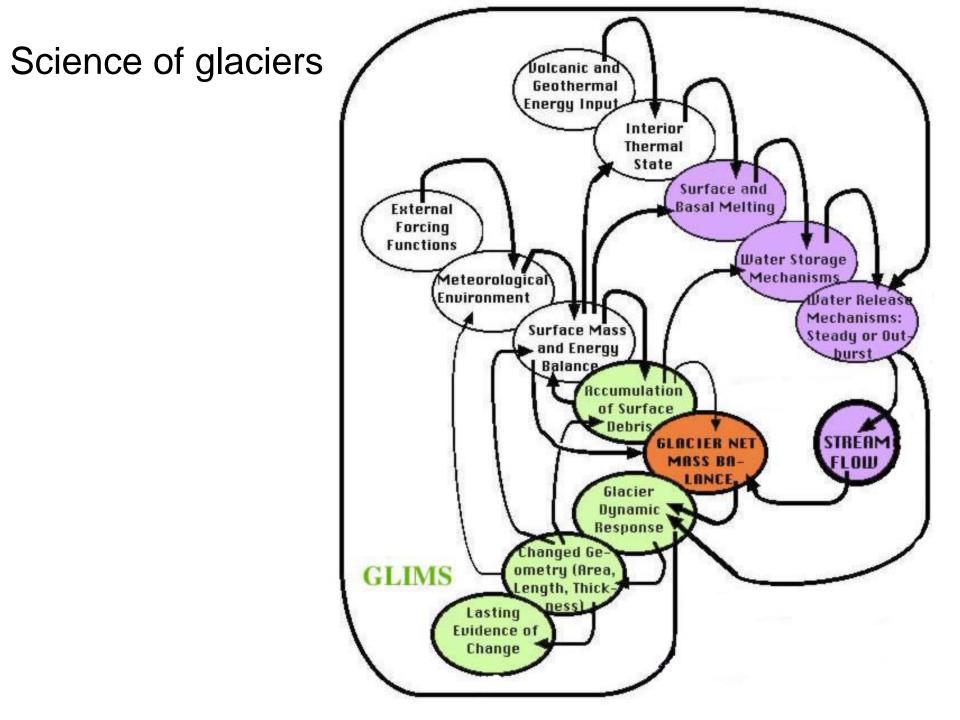
- -- U.S. institutions funded by six NASA grants (Office of Earth Science), \$1.6M/yr
- -- GLIMS Coordination Center (USGS/Flagstaff) and ASTER Science Team membership funded by NASA and USGS Cryosphere Program.

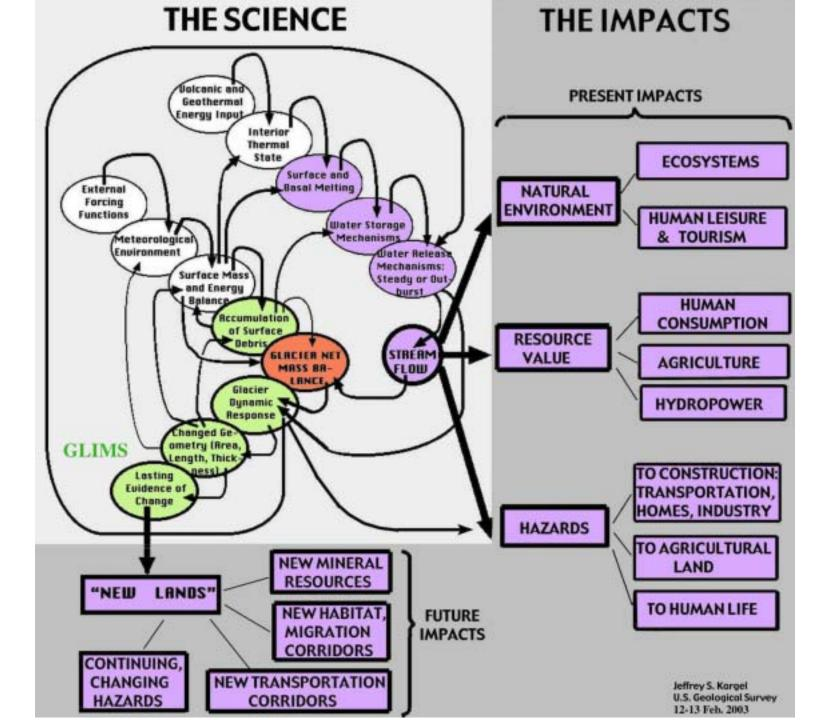


•GLIMS is an international consortium of 25 regional centers

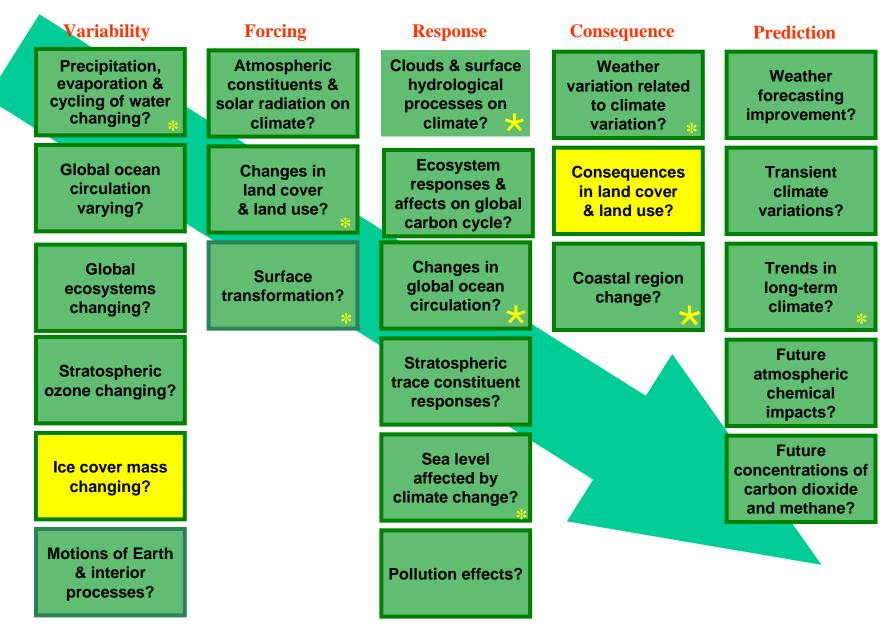
- •82 cooperating institutions worldwide
- •Coordinated by U.S. Geological Survey Flagstaff







Science Questions from the Research Strategy



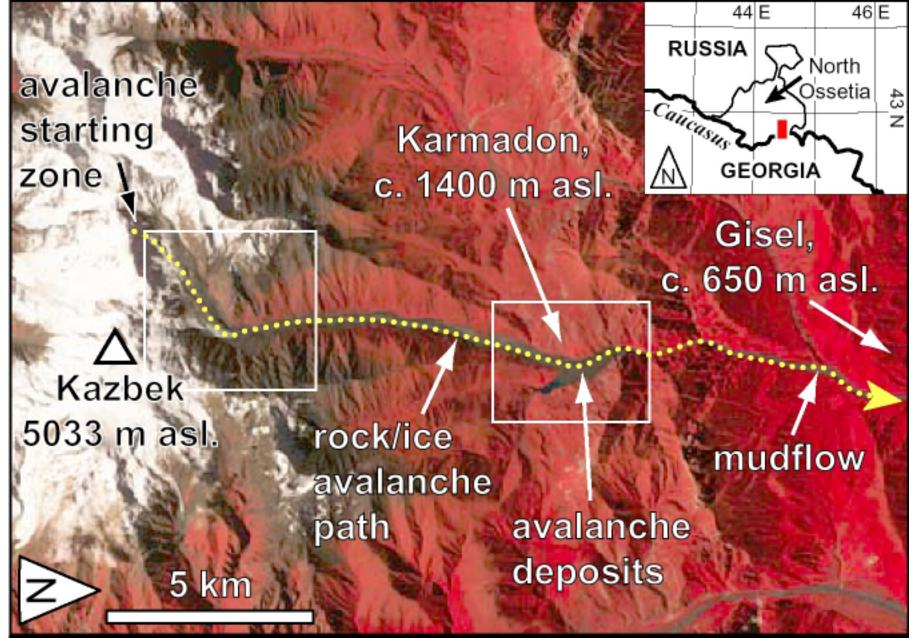
Glaciers in the context of 12 major national research applications

Major research applications

Potentially significant research applications



Kolka Glacier disaster - ASTER rapid response



From: Kääb, Wessels, Haeberli, Huggel, Kargel, and Singh Khalsa. Rapid ASTER imaging facilitates timely assessment of glacier hazards and disasters, in press, EOS

Kolka Glacier disaster

- 80 million cubic meter rock/ice avalanche and subsequent debris/mud flows on September 20, 2002
- Overran Karmadon village 18 km down valley
- Over 120 killed
- Mudflow continued 15km further down valley
- Rapid ASTER imaging response over several days following emergency.
- ASTER data used by emergency response teams

